

# Scarborough Harbour

Alternative Master Plan March 2024



#### Proposal Summary

#### **Proposal Summary**

The alternative Masterplan proposal for Scarborough Harbour addresses the community concerns with the current TMR Masterplan proposal. It will provide enchancements in:

- Hospitality, dining & retail
- Events, activities and activation
- Boat ramp capacity
- Usable Green space
- Harbour views & destinations
- Wildlife habitat & protection
- Wayfinding & CPTED



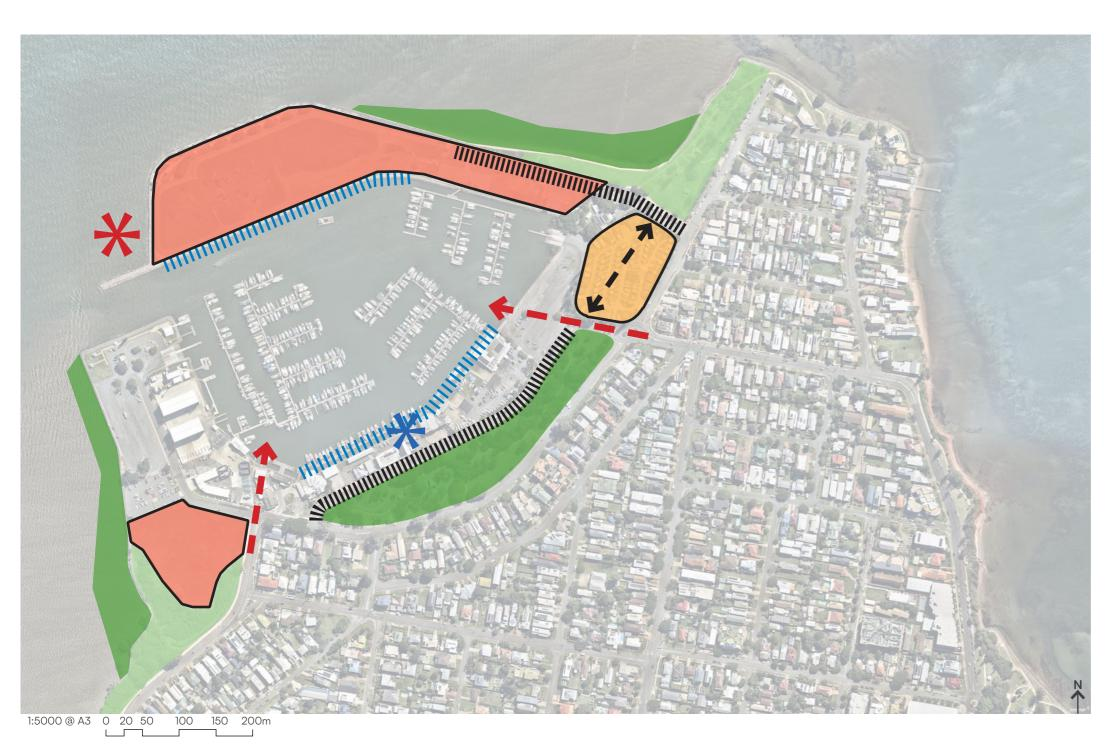
#### **Existing Vs. TMR Masterplan**

	Existing Conditions	TMR Masterplan	Change (Value)	Change (%)
Green Space (Ha)	12.06 Ha	6.42 Ha	- 5.64 Ha	- 47 %
Industry Area (Ha)	4.37 Ha	8.6 Ha	4.23 Ha	97 %
Land Reclamation (Ha)	17.08 Ha	16.46 Ha	0.62 Ha	- 4 %
Parking (Spaces)	556	618	62	11 %
Parking - Trailer (Spaces)	225	190	- 35	- 16 %

**Existing Vs. Proposed Masterplan** 

	Existing	Proposed	Change	Change
	Conditions	Masterplan	(Value)	(%)
Green Space (Ha)	12.06 Ha	11.47 Ha	- 0.59 Ha	- 5 %
Industry Area (Ha)	4.37 Ha	8.9 Ha	4.53 Ha	104 %
Land Reclamation (Ha)	17.08 Ha	21.19 Ha	4.1 Ha	24 %
Parking (Spaces)	556	916	360	65 %
Parking - Trailer (Spaces)	225	264	39	17 %

#### **Existing Conditions**



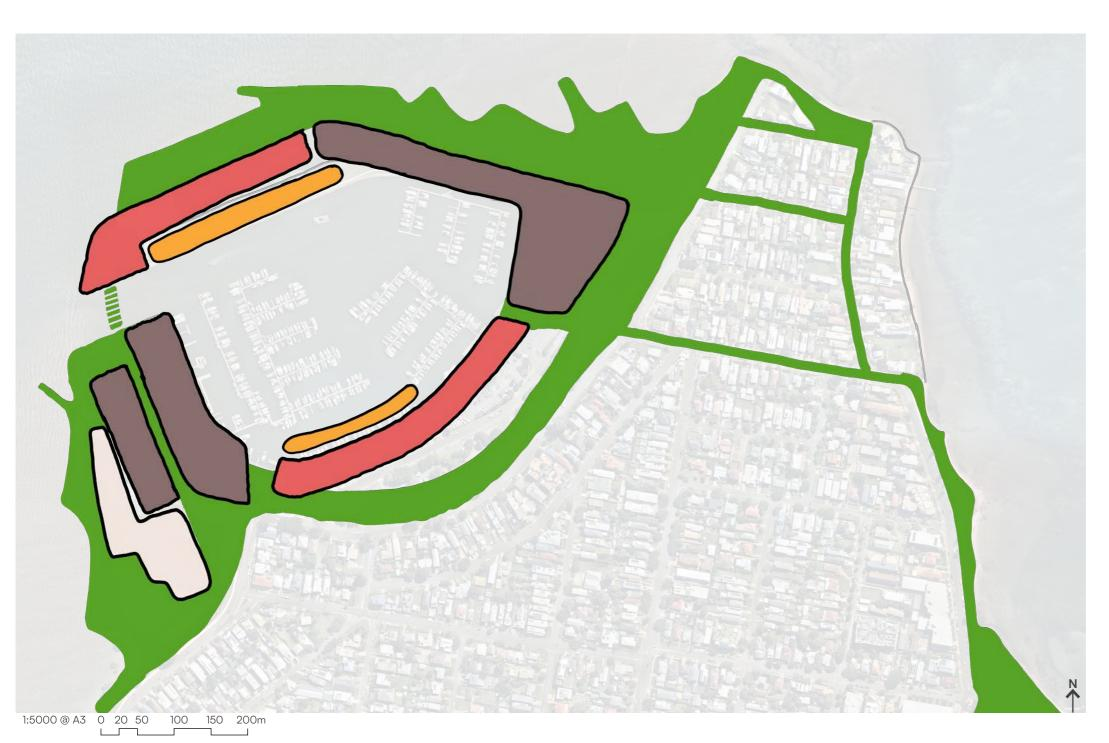
- Amenity improvement / waterfront relocation opportunity
- Waterfront & parkland improvement opportunity
- Place sensitive industry development opportunity
- --> Key marina view & public access opportunity
- **←** → Access improvement opportunity
- \* Iconic public destination opportunity
- Parking & access constraints
- Public boardwalk opportunity
- X Loading & servicing challenges
- Environment protection & enhancement opportunity

#### TMR Proposed Masterplan



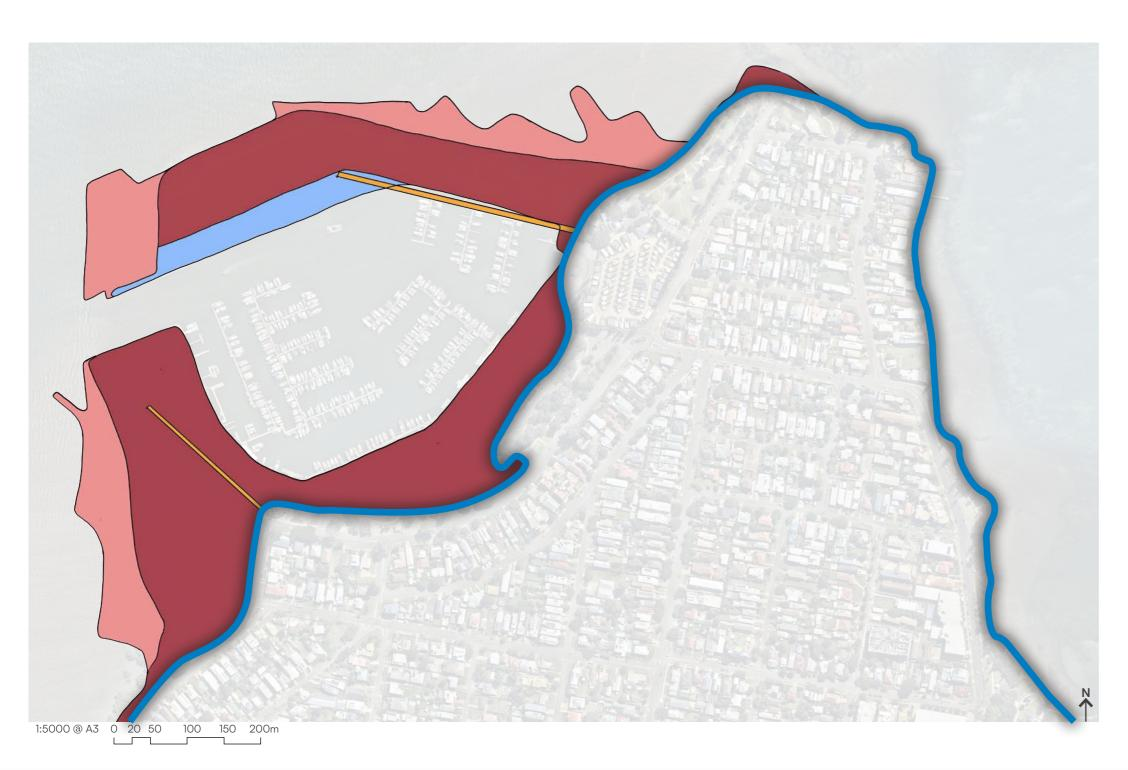
- Suggested Marine Industry for this location prefers harbour access
- Query extent of Marine Industry demand
- Carpark located in prime position on north of harbour
- Extended travel distance creates additional cost and time for tourism operators and loss of spectacle with fishing trawlers

#### **Proposal Summary**



- Commercial Activity Centre
- Public Boardwalk
  - Working Marine Industry
    - Mechanical, electrical services, marine engineering workshop
    - Boat repair & maintenance
  - Sail makers, marine trimmers, boat detailing, upholstery
  - Slip yard
  - Fuelling facilities and fuel storage
  - Dry storage
  - Chandlery
  - Bait, tackle and ice supplies
  - Rubbish collection, sewage disposal, biosecurity facilities
  - Administration office
- Destination Holiday Park
  - Greenspace

#### Reclaimed Land



- Original Foreshore Location 1956
- Original Jetty Locations 1956
- Land reclaimed since harbour inception 1964
- Proposed land reclamation areas for foreshore improvement
- Proposed excavation areas for harbour expansion

#### Framework for Renewal



Recreation & Green Spaces



Commercial & Harbour Industry



Road & Parking

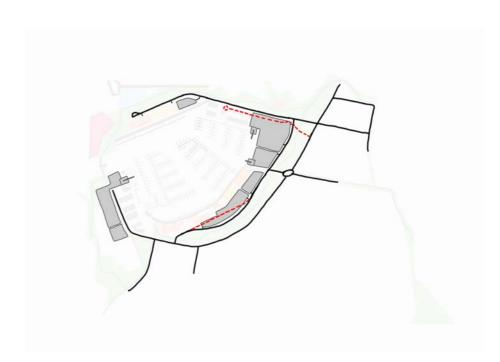
#### Framework for Renewal



Recreation & Green Spaces



Commercial & Harbour Industry



Road & Parking

# Recreation & Green Spaces

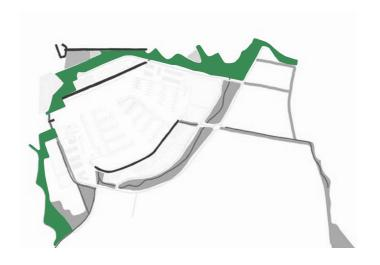


#### Recreation & Green Spaces



- Coastal Parkland
- 2 Upgraded & extended parkland with new coastal links
- 3 New Pedestrian Green Link
- 4 Public Boardwalks
- 5 Bridge & Parkland
- 6 Marina Views Plaza
- 7 Ocean Baths & Swimming Pools
- 8 Bathing Jetty
- 9 Fishing Jetty
- 10 Relocated Dining Pavilion
- 11 Coastal Habitat Expansion
- Greenspace
  - Public Boardwalks
- Pedestrian Path Network

#### Coastal Parkland







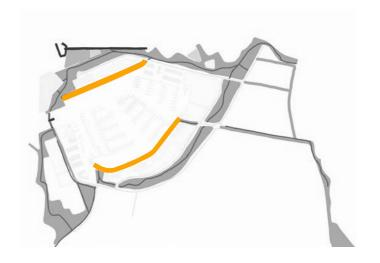


Jack Evans Boat Harbour | Qld



Proyecto Volcadero | Venezuela

#### Public Boardwalks







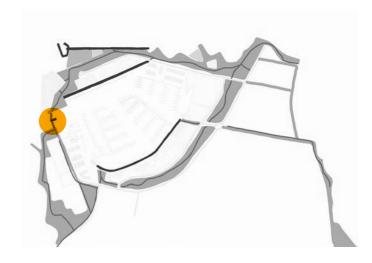


Cairns Esplanade | Qld



Hillarys Boat Harbour | WA

# Retractable Bridge Link





V&A Waterfront Bridge | South Africa

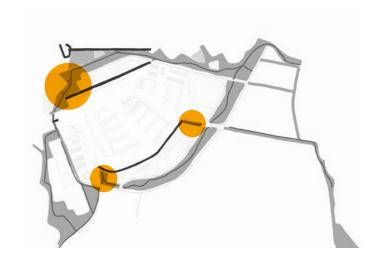


Great Harbour Bridge | Taiwan



Tallinn Harbour Bridge | Estonia

#### Waterfront Plazas







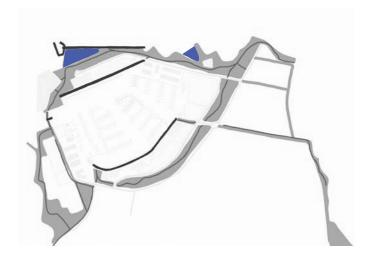


Waitemata Harbour | New Zealand




Huanglong Waterfront | China

#### Ocean Baths







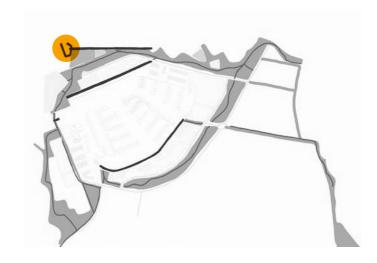


Aarhus Harbor Bath | Denmark



Aarhus Harbor Bath | Denmark

# Bathing Jetty





Copenhagen Harbor Bath | Denmark

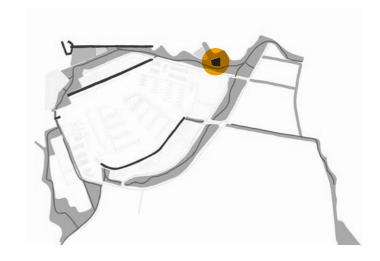


Kastrup Sea Bath | Denmark



Knubben Bath | Norway

# Dining Pavilion







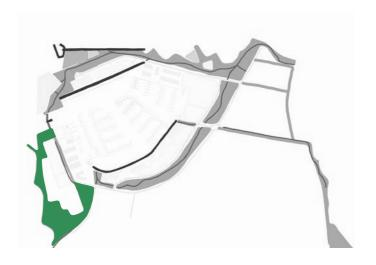


Long Reef Surf Club | NSW



East Beach Cafe | England

# Coastal Habitat Expansion







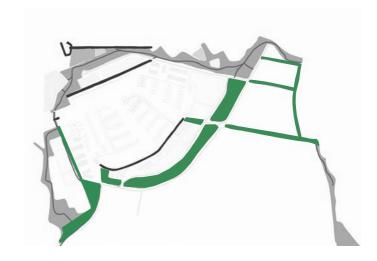


Benjakitti Forest Park | Thailand



Don River Valley Park | Canada

#### Green Links










Prince Edward Parade | Qld



Green Belt of Vitoria Gasteiz | Spain

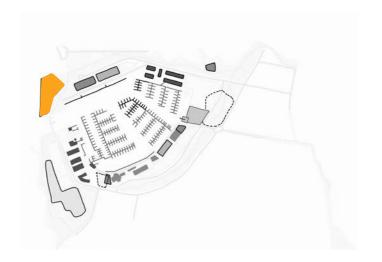
# Commercial & Harbour Industry



#### Commercial & Harbour Industry



# Subtropical Coastal Aquarium & Research Centre







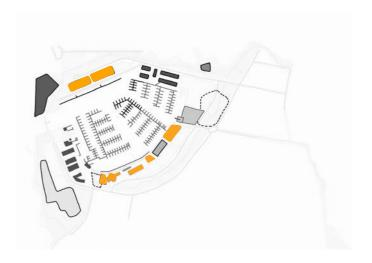


Marine Life Centre | Saudi Arabia



Marine Life Centre | Saudi Arabia

#### Public Mixed Use









Hillarys Boat Harbour | WA

#### Seafood Market







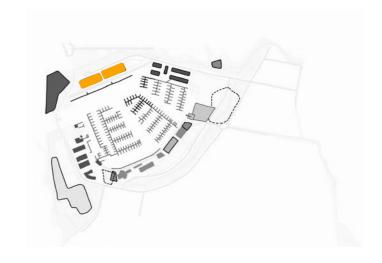


Besiktas Fish Market | Turkey



Sydney Fish Market | NSW

# Signature Hotel







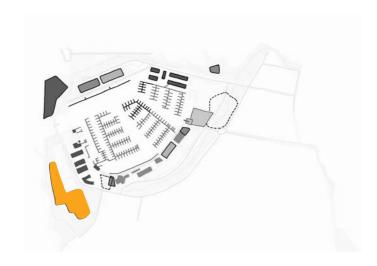


Marina Mirage | Qld



MACq 01 Hotel | Tasmania

# Destination Holiday Park







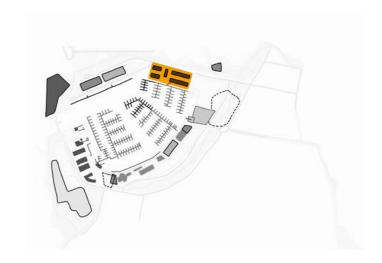


Big 4 Caloundra | Qld



Sandstone Point Holiday Resort | Qld

# Marine Industry










Conwy Marina | Wales

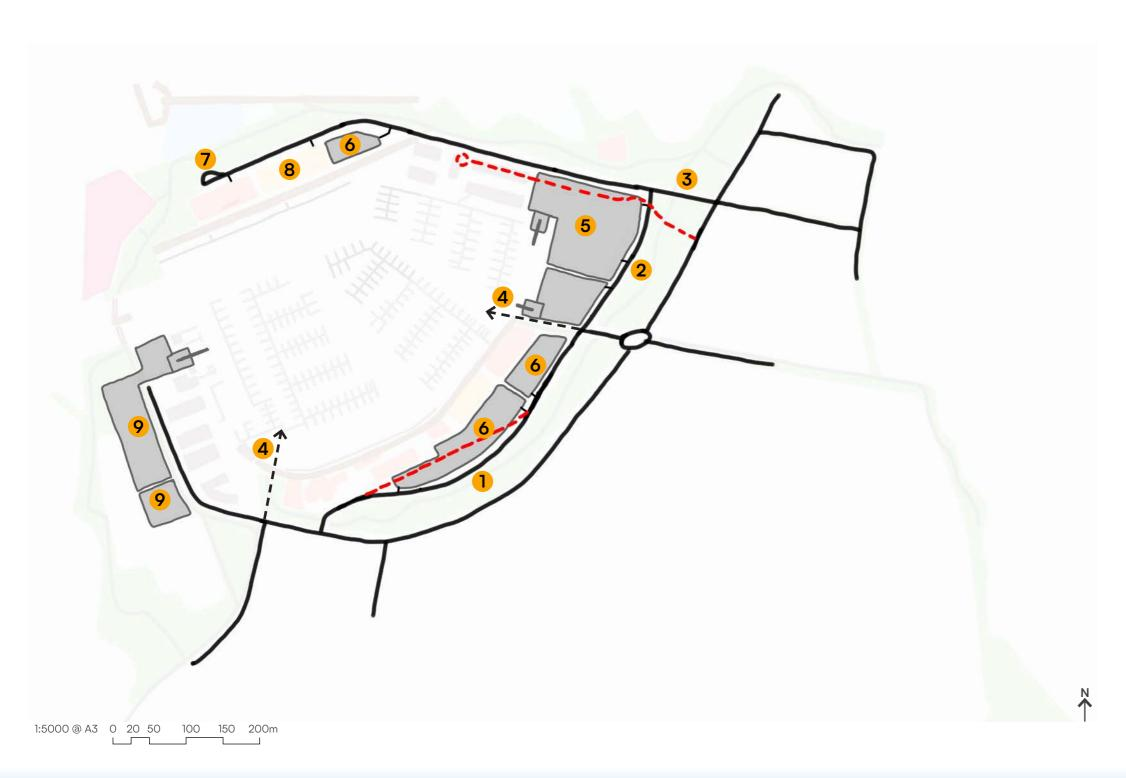


Yalikavak Palmarina | Turkey

# Roads & Parking




#### Roads & Parking



- Realignment of Bird O'Passage
  Parade
- 2 Extension of Bird O'Passage Parade
- 3 Realigned road connection to Third Avenue
- 4 Key view from main intersection
- Relocated Scarborough Public BoatRamp and parking
- 6 New & expanded public carparking
- New passenger drop-off and vehicle turnaround
- 8 New building underground carparking
- 9 No change to existing
- Carparking
- Road Network
- Demolition

# Proposed Master Plan



#### Alternative Masterplan

#### Diagram



- 1 Coastal Parkland
- 2 Ocean Baths & Swimming Pools
- 3 Subtropical Coastal Aquarium & Research Centre
- 4 Mixed Use incl Signature Hotel
- 5 Public Mixed Use Dining
- 6 Dining Pavilion
- 7 Moreton Bay Boat Club Expansion
- 8 Seafood Market
- 9 Marina Views Plaza
- 10 Public Boardwalks
- 11 Bridge & Parkland
- 12 Thurecht Park Expansion
- 13 Coastal Habitat Expansion
- 14 Destination Holiday Park
- 15 Bird O'Passage Parade Extension
- 16 Public Parking
- 17 MBBC Boat Yard & Ramp
- 18 Boat Ramp & Trailer Parking
- 19 Additional Marina Berths
- 20 Tourism & Ferry Berths
- 21 Fishing Berths
- 22 Marine Industry

#### Alternative Masterplan

Detailed



- 1 Coastal Parkland
- 2 Ocean Baths & Swimming Pools
- 3 Subtropical Coastal Aquarium & Research Centre
- 4 Mixed Use incl Signature Hotel
- 5 Public Mixed Use Dining
- 6 Dining Pavilion
- 7 Moreton Bay Boat Club Expansion
- 8 Seafood Market
- 9 Marina Views Plaza
- 10 Public Boardwalks
- 11 Bridge & Parkland
- 12 Thurecht Park Expansion
- 13 Coastal Habitat Expansion
- 14 Destination Holiday Park
- 15 Bird O'Passage Parade Extension
- 16 Public Parking
- 17 MBBC Boat Yard & Ramp
- 18 Boat Ramp & Trailer Parking
- 19 Additional Marina Berths
- 20 Tourism & Ferry Berths
- 21 Fishing Berths
- 22 Marine Industry

# Alternative Masterplan

Staging

